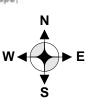


Mascoma River Crossing # 5 Bank St. Ext. Zone 12

On the go? Use m.bing.com to find maps, directions, businesses, and more



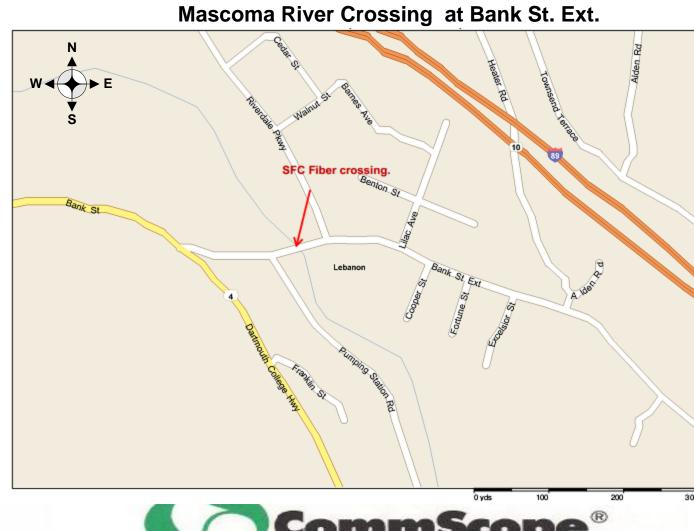






Mascoma River Crossing Bank St. Ext.



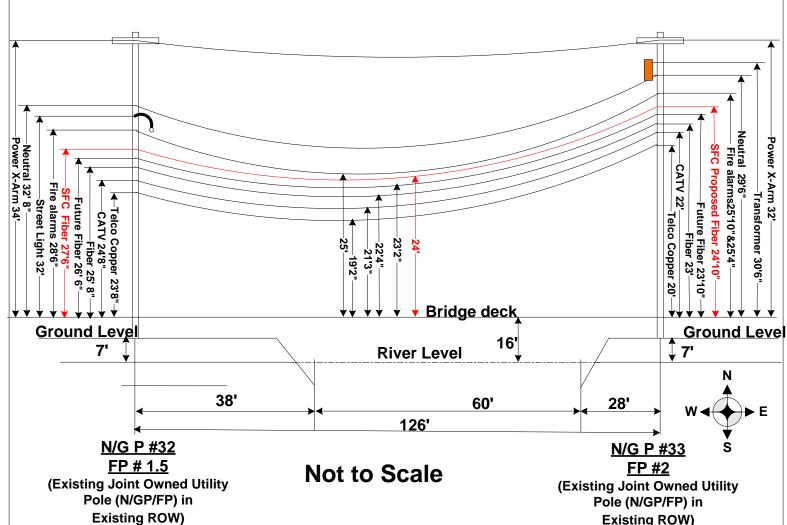


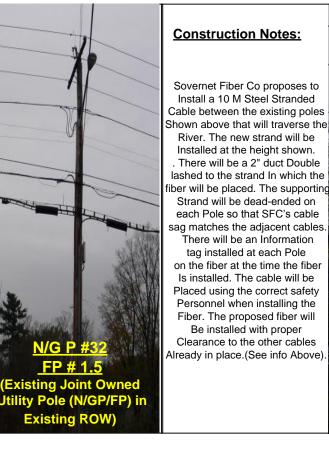
CommScope®

Spanmaster ® Release 3.1 Sag / Tension Computations Sovemet Fiber Corporation 11/01/12 Mascoma River at Ban Mascoma River Crossing North side of Bank St. at Pumping Station St.

1	X-SECT AREA	EFF	NOMINAL	EFF.ED COEF	F,	CABLE	E*A L BEAF CAPA	RING CITY	MAX. RATED LOAD		
Selected Cables	(sq.in)	(psi)	(in)	(1/F)) ·	(Ib/ft)	(Ib	8)	(ibs)		
5/16*11.2mEHS	0.0595	2.60E+07	0.313	5.608	E-06	0.205	0 154	45960	11200)	
ORF-2*D-072-LN	4,4300				E-06	1.030		31600	2580		
Bundle			2.688			1.235	0				
			NESC	RESU	JLT	s					
Loading Condition	Terro. Lo	ole los oud Thick (Wind Wind Sovelant Load B/R Roles R	Result Losd + Const 300	Sep t		% Len Dig From Input Conditions	Sag 62 Point 50.00 E	Harz Sag Comp	Vert Sig Comp	Vactor Angle Deg
Rule 251 - Medi	um15.0 0.1	913 .25	.2 4.0	2.597	2.21	2327	0.04	1.40	0.98	1.98	26.3

232A1 120.0 0.000 .00	.0	0.0	1.235 2.02		0.03		0 2.02 0.0
Span Length = 126.00 ft Span Sag = 1.58 ft (18.9 in)			Temp (F)	Midspan Sag (ft)		% Length Change	Clearance
Span Tension = 1,556 lb Max Load = 11,200 lb Usable load (60%) = 6,72 Catenary Length = 126.052 ft Stress Free Length @ Installed Temperature = 125.9			-40.0 -30.0 -20.0 -10.0 .0 10.0	1.26 1.30 1.34 1.38 1.43 1.43	1,943 1,884 1,826 1,770 1,715 1,663	-0.32 -0.31 -0.31 -0.31 -0.31 -0.31	N/A N/A N/A N/A N/A
Unloaded Strand Sag = .42 ft (5.1 in) 0.34 % Tension ≃ 958 lb			20.0 30.0 40.0 50.0 60.0 70.0 80.0 90.0 100.0	1.52 1.57 1.61 1.66 1.71 1.76 1.81 1.87 1.92	1,612 1,564 1,517 1,473 1,430 1,389 1,350 1,313 1,277	0.00 0.00 0.00 0.01 0.01 0.01 0.01 0.02 0.02	N/A N/A N/A N/A N/A N/A N/A
			110.0 120.0 130.0 140.0	1.97 2.02 2.07 2.13	1,244 1,212 1,181 1,152	0.02 0.03 0.03 0.03	N/A N/A N/A







Existing ROW)

Mascoma River Crossing at Bank St. Ext.

R	CHR Solutions								
	SOVERNET. COMMUNICATIONS 5 Canal Street Bellow Falls, VT 05101 802-460-9100								
WHAT AND	WO:								
WARA	ROUTE:		Zone 12						
	ROW:	Public	DATE						
	STAKED BY:	DLY	DATE	3-28-13					
	REV BY:		DATE						
MA	PROJECT:	Cell Tower on Tower Rd. Mascoma River crossing Bank St. Ext							
GHOI	ROUTE:								
ROW	SHEET:	2	OF	2					